

## Crown Pastoral Land Tenure Review

# Lease name : AWAPIRI STATION

Lease number : PM 016

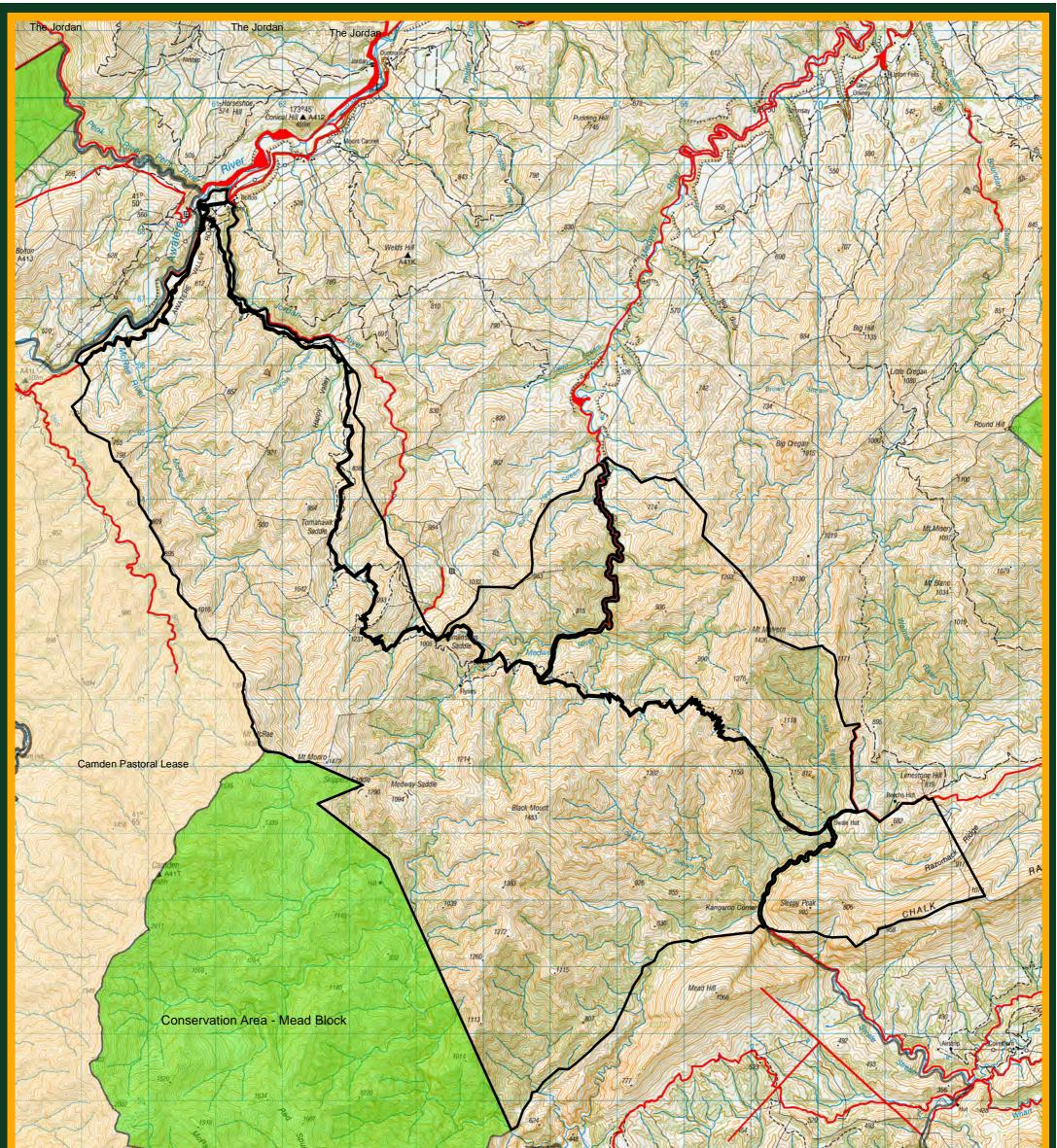
## Plan attaching to the Conservation Resources Report

- Topo/Cadastral Map
- Landscape Values

The following plan forms page XX of the Conservation Resources Report provided by the Department of Conservation.

It is released under the Official information Act 1982.

#### December





### Topography - Awapiri Station Pastoral Lease Conservation Resources Report 2010



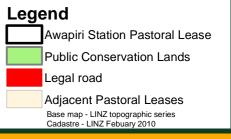
Department of Conservation Te Papa Atawhai

New Zealand Government

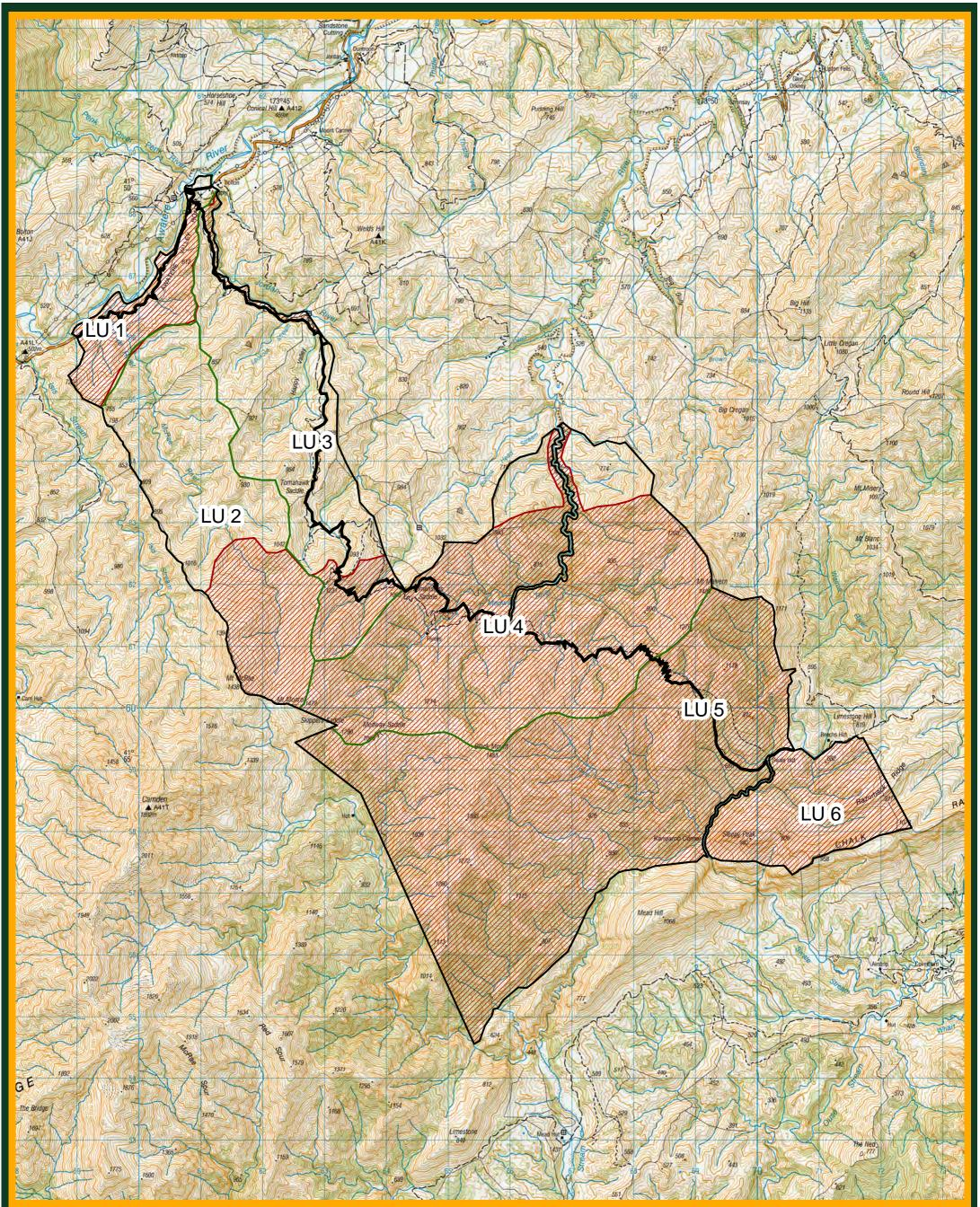
**Canterbury Conservancy - Tenure Review** 

Kilometres

W



G:\GIS\Tenure\_Review\Pastoral\_Lease\Awapiri\Awapiri CRR Topo.mxd



#### Landscape Values - Awapiri Station Pastoral Lease Conservation Resources Report 2010



Department of Conservation Te Papa Atawhai

 $\label{eq:GIS} G: G: GIS \ \ \ CRR \ \ Landscape \ \ Values.mxd$ 

New Zealand Government

**Canterbury Conservancy - Tenure Review** 

Kilometres

W

Legend Awapiri Station Pastoral Lease Awapiri Station Landscape Units Awapiri Station Landscape Values Base map - LINZ topographic series Cadastre - LINZ Febuary 2010

8 October 2010