

## Crown Pastoral Land Tenure Review

Lease name: HOME HILLS

Lease number: PO 383

## Conservation Resources Report - Part 4


As part of the process of Tenure Review, advice on significant inherent values within the pastoral lease is provided by Department of Conservation officials in the form of a Conservation Resources Report. This report is the result of outdoor survey and inspection. It is a key piece of information for the development of a preliminary consultation document.

Note: Plans which form part of the Conservation Resources Report are published separately.


These documents are all released under the Official information Act 1982.

**April** 


06




Gully to east of Falls Dam showing shrublands.



Outwash fans viewed from base Hawkdun Mountains looking down Ten Chain Creek. Manuherikia River & Falls Dam in Distance.



Manuherikia Gorge below Falls Dam. Home Hills on left



Falls Falls Dam showing part of dam wall & glory hole. Home hills on right