

Crown Pastoral Land Tenure Review

Lease name: MT DASHER

Lease number: PO 030

Conservation Resources Report - Part 6

As part of the process of Tenure Review, advice on significant inherent values within the pastoral lease is provided by Department of Conservation officials in the form of a Conservation Resources Report. This report is the result of outdoor survey and inspection. It is a key piece of information for the development of a preliminary consultation document.

Note: Plans which form part of the Conservation Resources Report are published separately.

These documents are all released under the Official information Act 1982.

March

05

RELEASED UNDER THE OFFICIAL INFORMATION ACT




Figure 1: Deep Creek below Mt Dasher.




Figure 2: The southside of Mt Dasher. In both figures 1 and 2 of note are the intact shrublands associated with the boulder streams and the extensive intact tussocklands.

RELEASED UNDER THE OFFICIAL INFORMATION ACT



Figure 3: Looking north from the Obi into the upper catchment of Deep Creek. The lower slopes of Mt Dasher are visible on the right.




Figure 4: Looking northeast from the Obi over the Kattothyrst to Siberia Hill

RELEASED UNDER THE OFFICIAL INFORMATION ACT



Figure 5: Area to the southwest of Siberia Hill




Figure 6: The area to the northwest of Siberia Hill. Scout Hill, which forms part of the lease's eastern boundary, is visible at the immediate left.