

Crown Pastoral Land Tenure Review

Lease name: REDCLIFFE


Lease number: PC 141

Public Submissions - Part 2

These submissions were received as a result of the public advertising of the Preliminary Proposal for Tenure Review.

October


05




ROUTE CLIMBS OUT OF REDCLIFFE STREAM ON OLD FARM TRACK THERE IS NO SECURE LEGAL ACCESS TO THE START OF THIS TRACK BECAUSE THE ROUTE RUNS THROUGH EXISTING FREEHOLD LAND



ROUTE ENTERS JACKS STREAM



ROUTE LEAVES JACK STREAM OVER A SPUR AND DESCENDS TO UPPER REDCLIFFE STREAM




ROUTE TURNS AROUND CORNER ON FENCE LINE


RELEASED UNDER THE OFFICIAL INFORMATION ACT




ROUTE CLIMBS UP FENCE LINE



ROUTE REACHES AN OPEN SHELF AREA



ROUTE RUNS THROUGH UPPER GULLY THIS GULLY WAS PROPOSED TO BE SCENIC RESERVE IN THE DOC CONSERVATION RESOURCES REPORT BUT WILL BECOME FREEHOLD UNDER THE PRELIMINARY PROPOSAL, IN THE LATTER CASE AN EASEMENT IS REQUIRED UP THE FENCE LINE.



ROUTE CLIMBS OUT OF GULLY TO LINK WITH LEGAL ROAD LINE UP RAT HILL STREAM