

Crown Pastoral Land Tenure Review

Lease name : RUGGED RIDGES

Lease number: P0 145

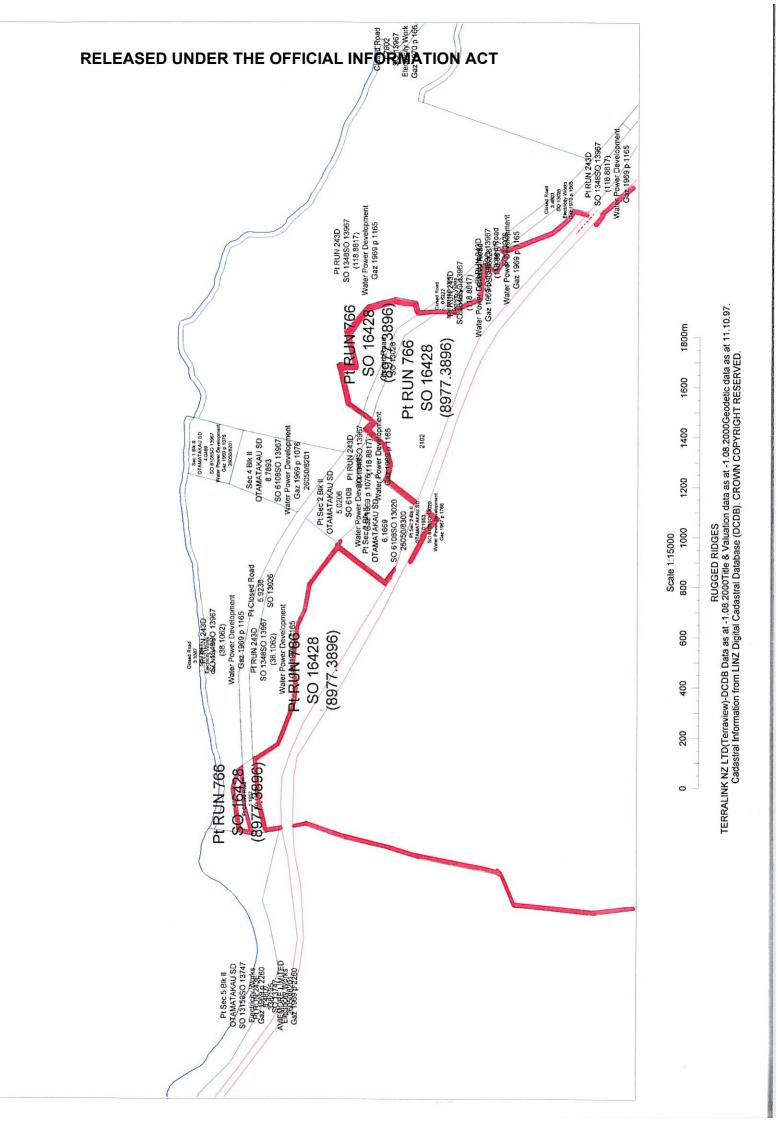
Due Diligence Report - Plans

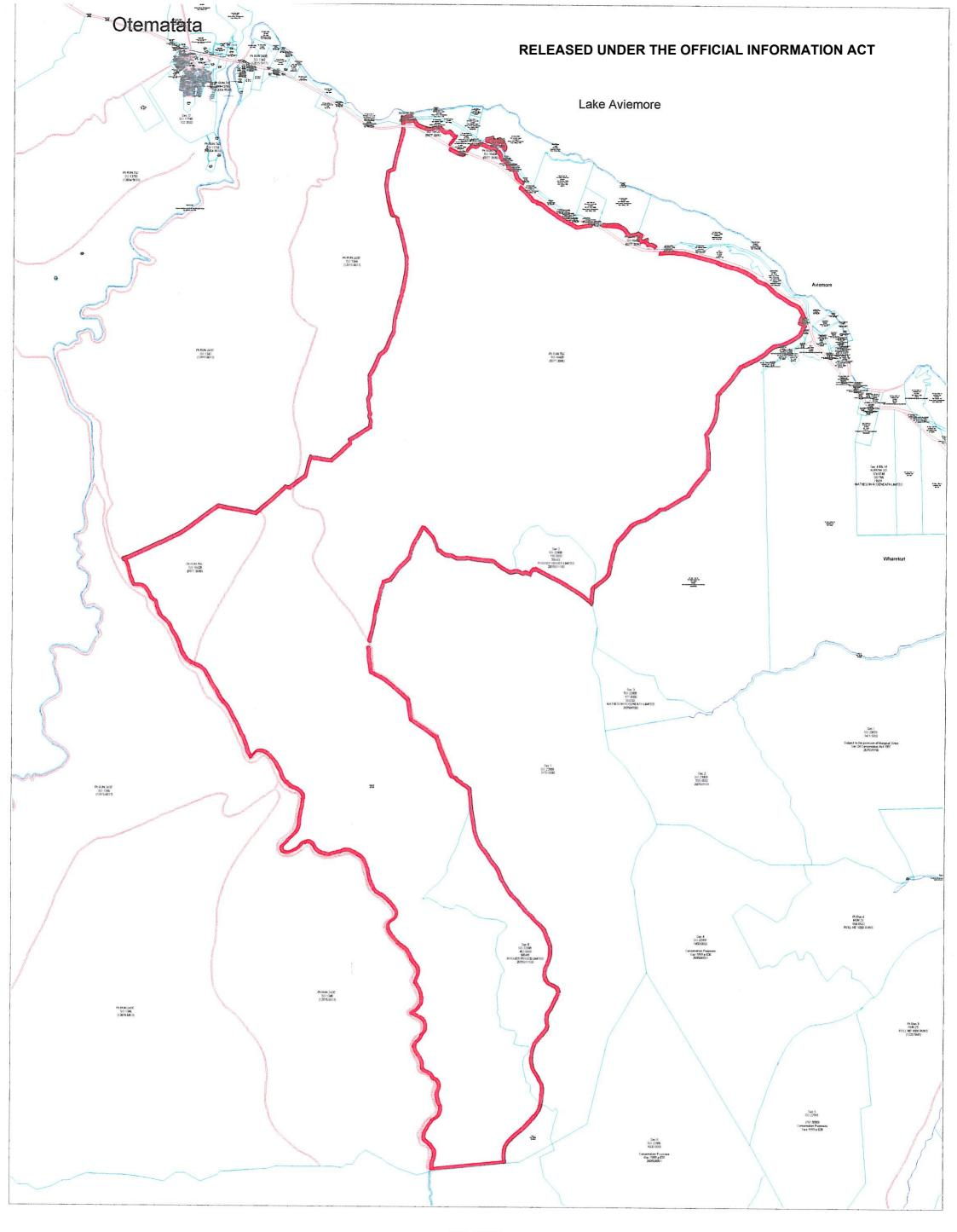
These plans attach to and support the Due Diligence Report.

They are released under the Official Information Act 1982.

October

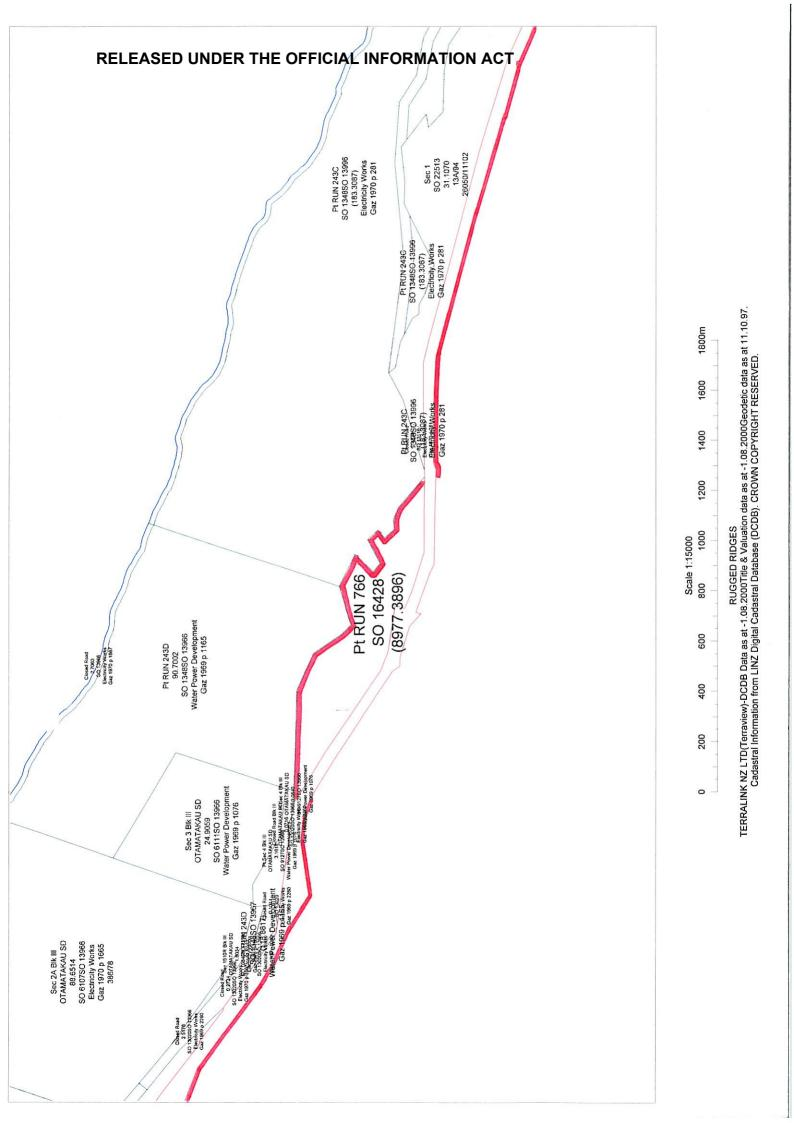
05

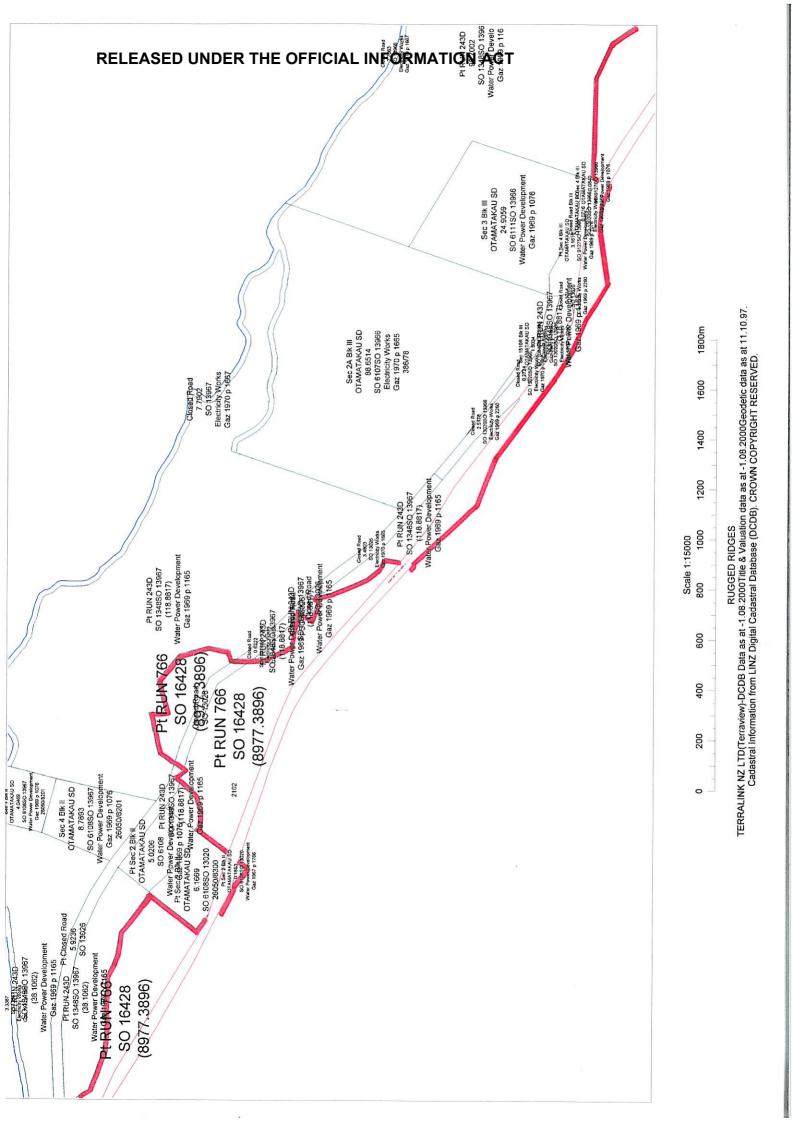




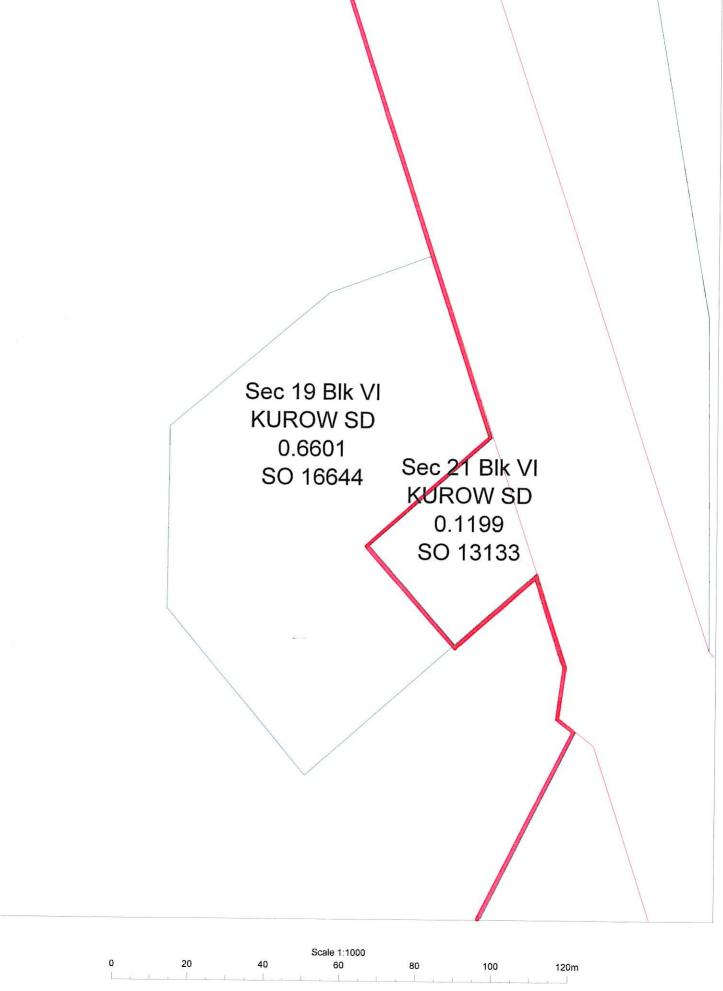
Scale 1:65000 8000m 7 1 8 3 - Land to the tendent of the tende

SEC 19 BLK VI KUROW SD TERRALINK NZ LTD(Terraview)-DCDB Data as at -1.08.2000Title & Valuation data as at -1.08.2000Geodetic data as at 11.10.97. Cadastral Information from LINZ Digital Cadastral Database (DCDB). CROWN COPYRIGHT RESERVED.





RELEASED UNDER THE OFFICIAL INFORMATION ACT



RUGGED RIDGES TERRALINK NZ LTD(Terraview)-DCDB Data as at -1.08.2000Title & Valuation data as at -1.08.2000Geodetic data as at 11.10.97. Cadastral Information from LINZ Digital Cadastral Database (DCDB). CROWN COPYRIGHT RESERVED.